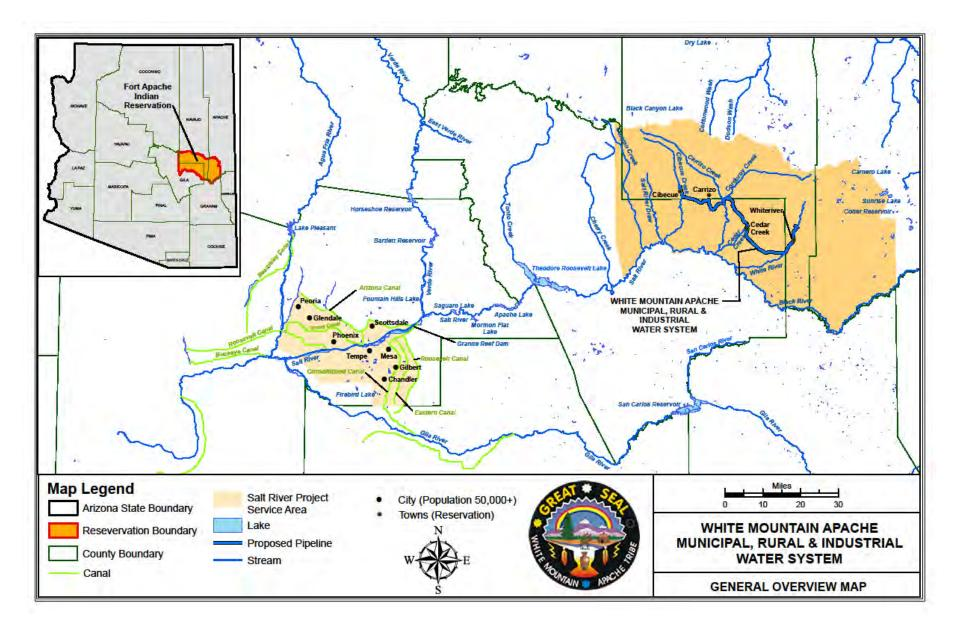
WRRC Conference Webinar Training: Drawing the Water Map

June 18, 2020

White Mountain Apache Tribe Rural Water System Chairwoman Gwendena Lee Gatewood

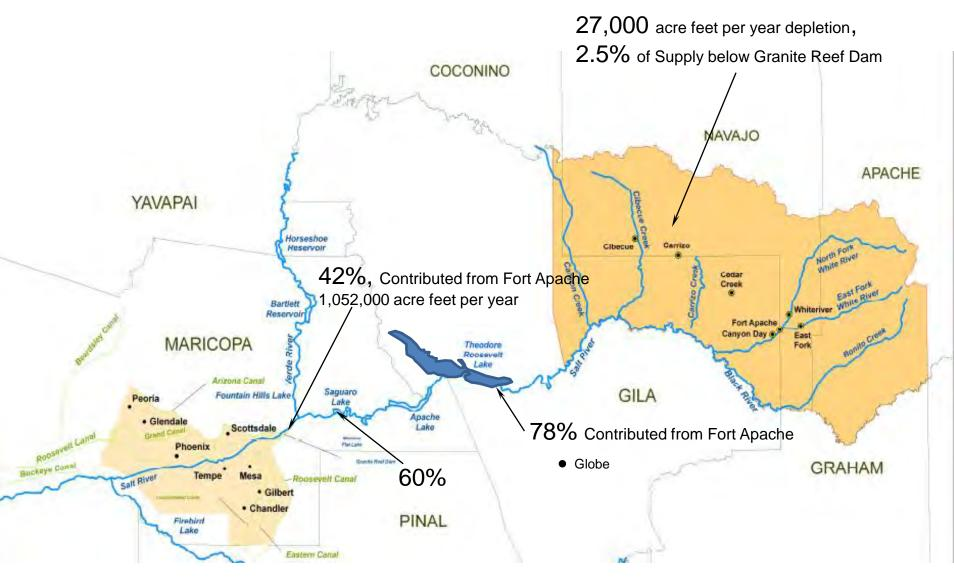




LOCATION MAP



Location Map



WATER RIGHTS ALTERNATIVES



Courtroom Litigation




Negotiated Settlement



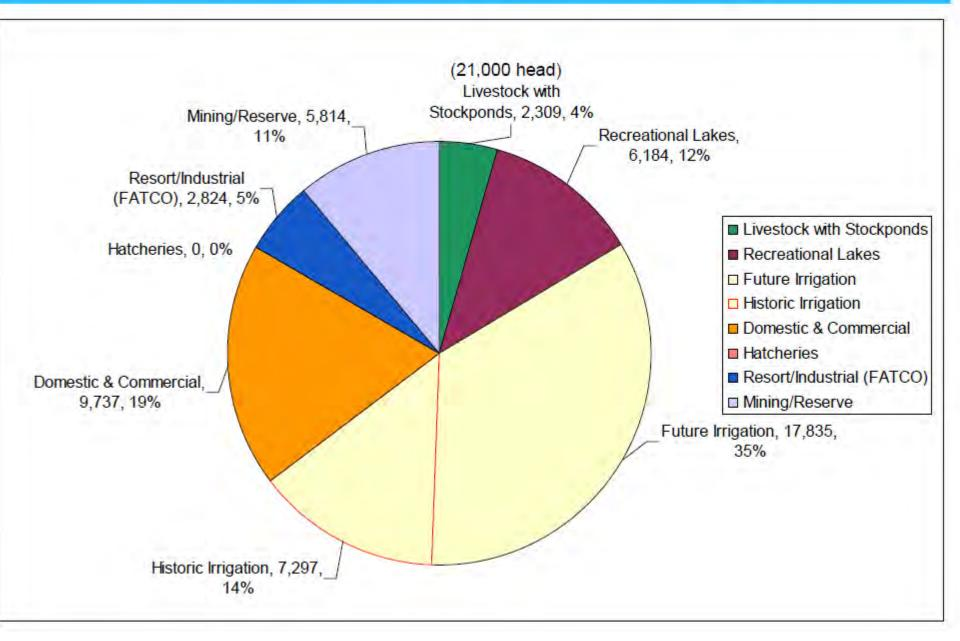
Do Nothing

Courtroom Litigation





Proposed Water Budget





Diversions and Depletions, af/yr

SUMMARY OF WATER BUDGET

Purpose	Units	Number	Diversion	Depletion
Irrigation				
Historic	acres	4,151	11,982	7,297
Future	acres	6,509	22,391	17,835
Evaporation				
Stock Ponds	acres	760	1,886	1,886
Existing Lakes	acres	2,027	2,121	2,121
Future Lake	acres	2,281	3,060	3,060
Reservoirs	acres		1,003	1,003
			,	,
Hatcheries			17,697	0
Domestic and Commercia	1			
Through Year 2100		93,833	21,316	8,527
Bonito Supplement	persons	93,833 12,672	3,024	1,210
Bonno Supplement	persons	12,072	3,024	1,210
Livestock	AUMs	21,000	423	423
Resort/Industrial	Vac Homes	30,000	8,790	2,824
		·	·	,
Mineral/Reserve			5,814	5,814
Total			99,506	52,000

9

WMAT Water Settlement Act















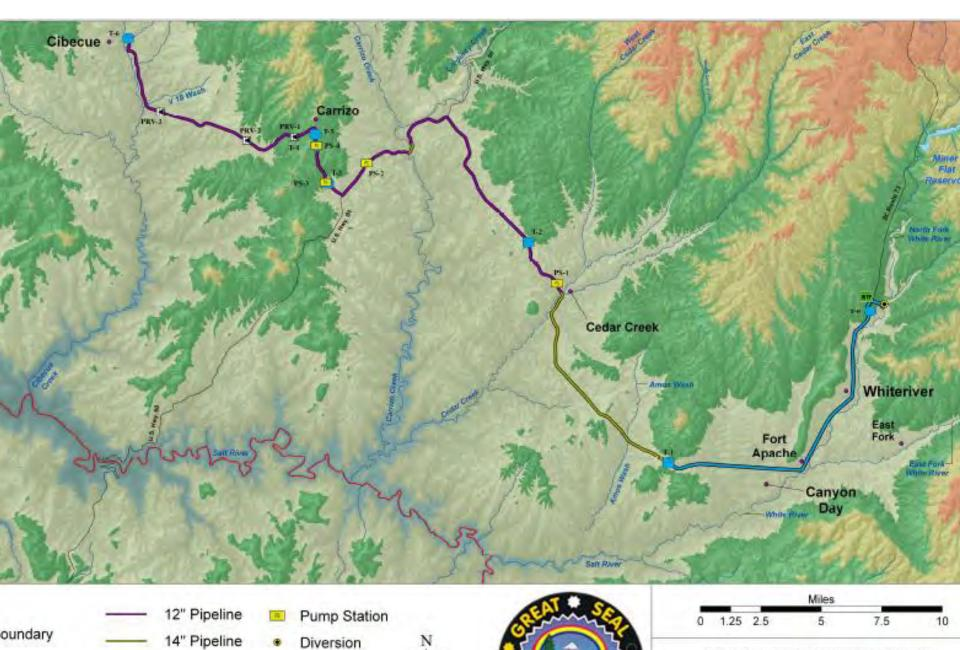












MHIII

20" Pipeline

WTP

HTP:

PRV

WHITE MOUNTAIN APACHE MUNICIPAL, RURAL & INDUSTRIAI

