
REQUIEM for the SANTA CRUZ

An Environmental History of an Arizona Rivez

Robert H. Webb, Julio L. Betancourt, R. Roy Johnson, and Raymond M. Turner



The Santa Cruz River through Tucson

Robert H. Webb Julio L. Betancourt R. Roy Johnson Raymond M. Turner

About the Authors

- Robert H. Webb
- Julio L. Betancourt
- R. Roy Johnson
- Raymond M. Turner
- Bernard "Bunny"
 Fontana (Foreward)

38 years professional experience in hydrology geomorphology, and a bunch of other ologys

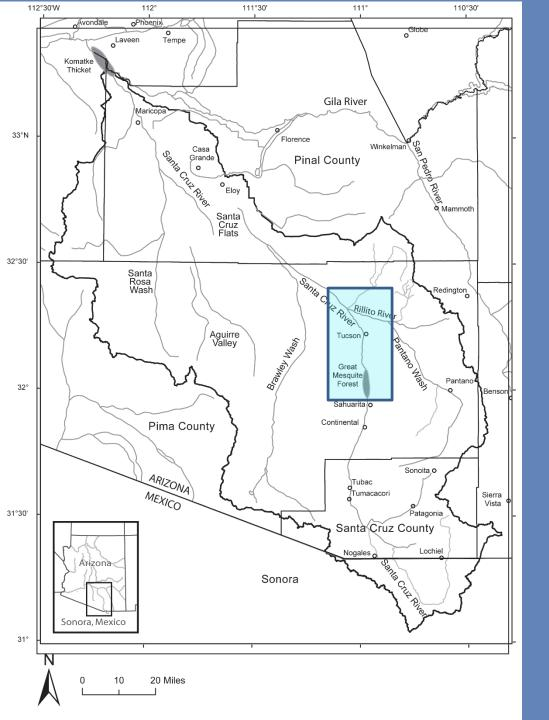
This Codger Klatch has a combined 260 years of professional experience

> 82 véars professional experience 62 years professional experience as an edelogistapeatroepologist, as an ornithologist and riparian ared clogistofogist cologist the earnpa crographey

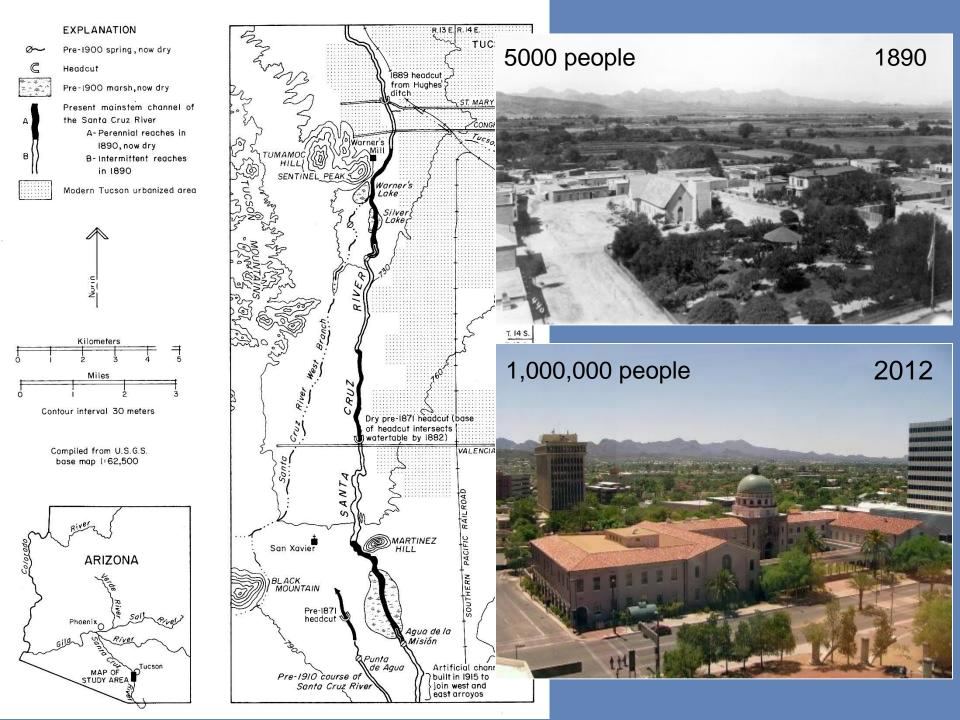
The 1983 Flood



EXMADA



Santa Cruz River Watershed

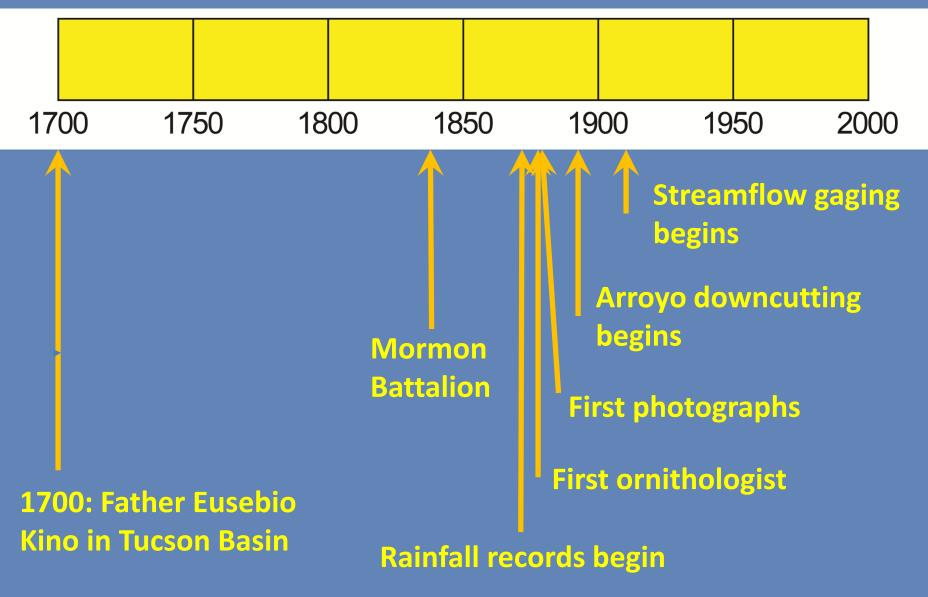


Tucson, View East on Congress Street from Powderhouse Hill

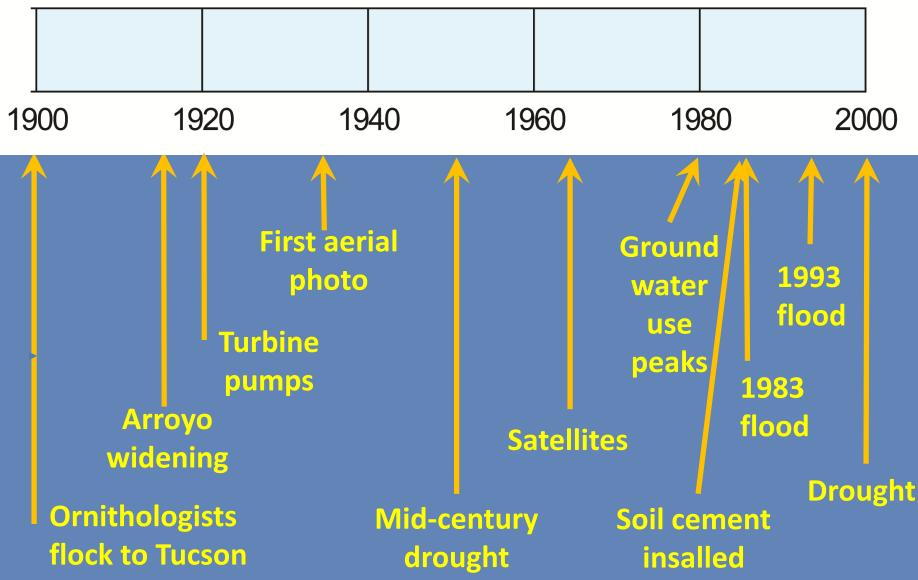




A Timeline

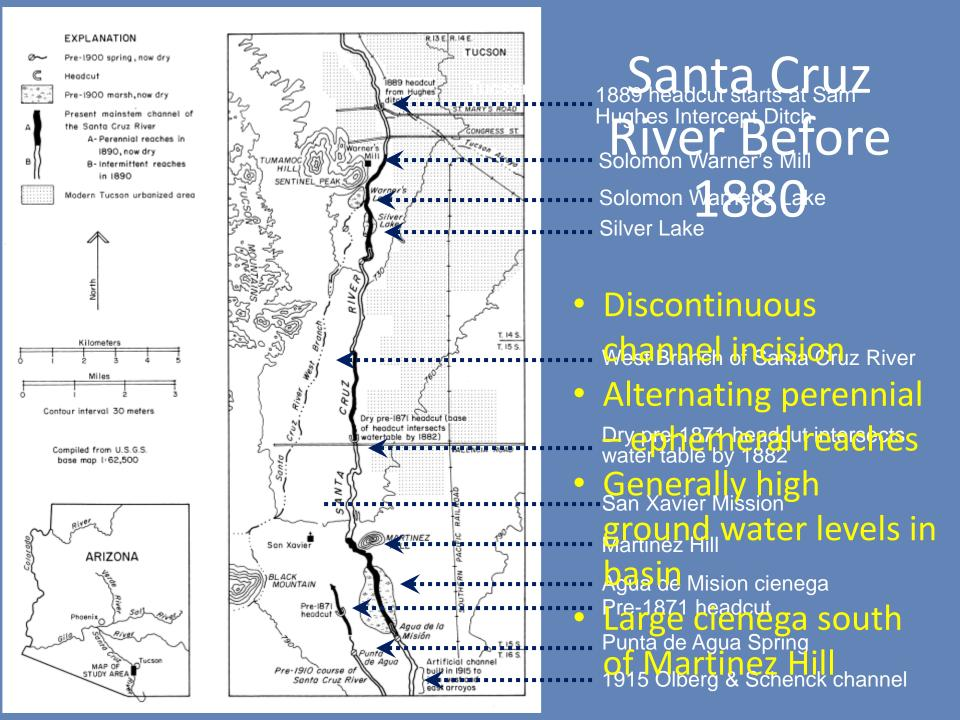


<u>A Timeline</u>




Environmental History

- The Santa Cruz River is one large uncontrolled experiment
- Cause effect: equifinality in landform development?
- An array of evidence, ranging from anecdotal (descriptions) to visual (photographs) to quantitative (measurements)
- Putting the pieces together is always a difficult task



The Santa Cruz River Was Not Perennial Its Entire Length

- Before 1878, the river had alternating perennial – ephemeral reaches related to groundwater discharge points where riparian vegetation established.
- The river was ephemeral, Continental to Pima Mine Road, and downstream from Marana.
- Headcuts were present, indicating a discontinuous arroyo.
- The reach through Tucson was unincised with high groundwater levels.



Santa Cruz River at 22nd Street

2001

The Santa Cruz River in the Tucson Basin Had Perennial Reaches in the 1800s


- The river flowed at Mission San Xavier and A Mountain from springs arising from high groundwater tables.
- The river supported discrete, discontinuous riparian forests.
- The river had a clam, fish, and extensive waterbird populations.
- The riparian zones had Wild Turkey and numerous other, now rare birds.
- Beaver were not in the Tucson Basin, but muskrat may have been.



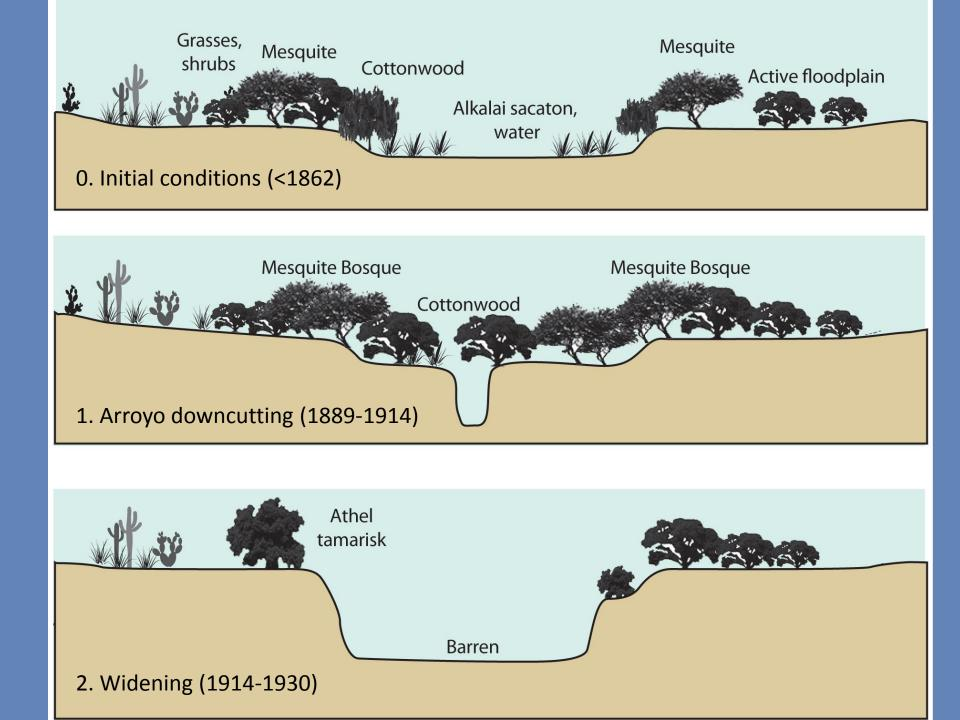
It's the Water, Stupid

- The Santa Cruz River began downcutting and coalescing in the 1880s.
- Channel downcutting and widening was associated with large and(or) frequent floods.
- Paleoarroyos developed many times in the past, most recently during the height of Hohokam/Sobaipuri settlement
- In 1890, downcutting was focused on Sam Hughes Ditch, designed to erode during floods and create an irrigation canal
- Abundant evidence remains of Hohokam canals in the Tucson Basin, indicating floodplain water diversions did not guarantee channel erosion.

October 1889 - Sam Hughes' Headcut



August 1890 – "Sam Hughes' headcut taking a walk to Silver Lake"

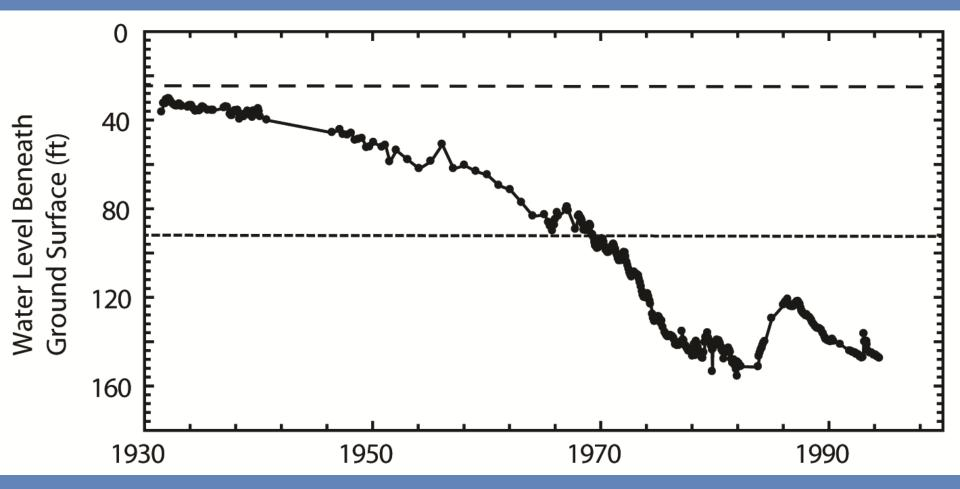


Cause of Arroyo Downcutting

- Climatic variability
- Livestock grazing
- Groundwater declines due to drought

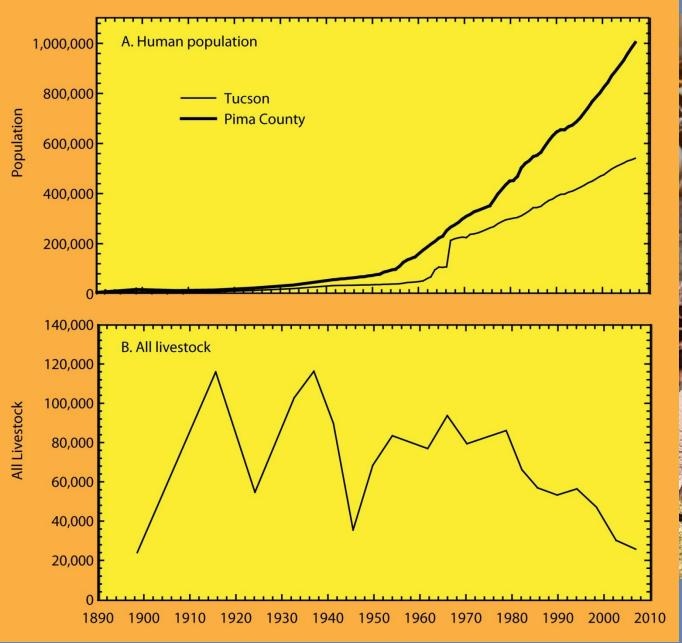
It takes water to transport sediment

The Groundwater – Drought Hypothesis

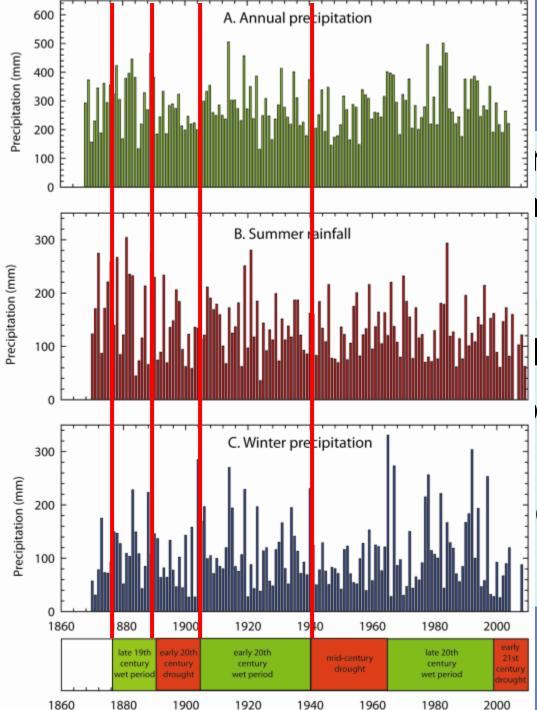


Plant-killing groundwater lowering (ca 1920s) occurred well after arroyo downcutting began (1878)

Land Use and Livestock



Really large numbers of vestock in the



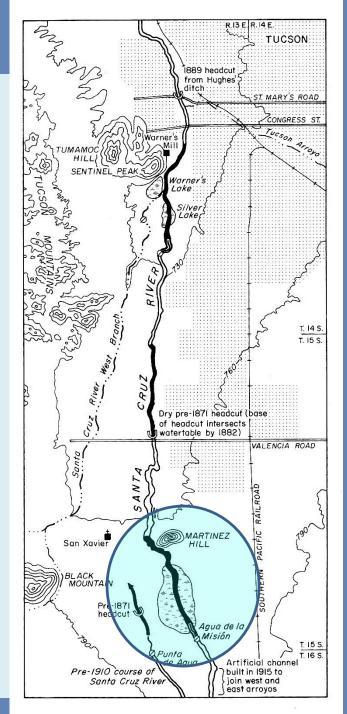
Channel Erosion

red during a time of

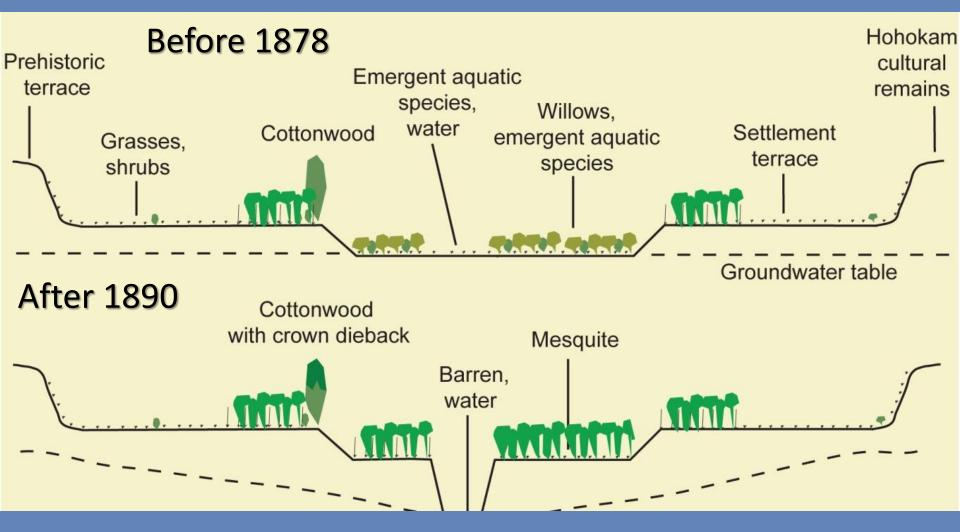
Precipitation Tucson University of Arizona, 1868-2008

The Great Mesquite Forest

- A major riparian area we call the Great Mesquite Forest occurred upstream from Martinez Hill and Mission San Xavier.
- First observations indicate an open cienega with alkali sacaton grasslands rimmed with a mesquite bosque and trees of enormous size (4-foot diameter, 65-75 feet tall).
- The arroyo downcut and drained the cienega, encouraging mesquite growth in the now unsaturated soils.
- Massive mesquites supported a worldclass avian ecosystem, attracting the top ornithologists in the US, 1900-1940.



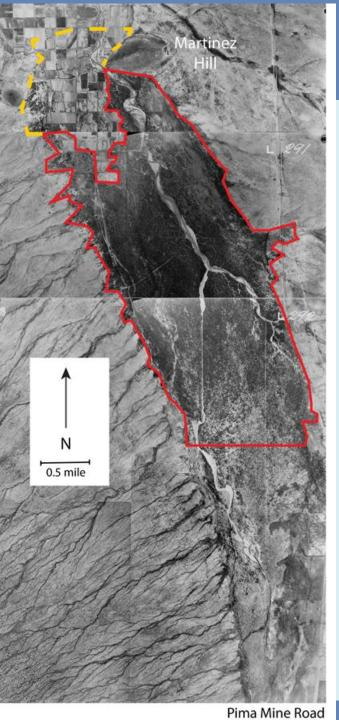
Drain the Cienega, Grow Trees



The Great Mesquite Forest (1912)



Open water behind the Indian Dam Arroyo walls Agricultural clearing



The Great Mesquite Forest (1936)

- This mesquite bosque was famous among ornithologists at the turn of the 20th century.
- More than a hundred species of neotropical migrant birds, waterbirds, and residents.
- Many of these birds no longer occur in the United States or are threatened or endangered species.



White-winged Dove

- White-winged Dove was perhaps the most common species of the Great Mesquite Forest
- In 1922, A.C. Bent wrote: "White-winged doves fairly swarmed through the thickets, and their tiresome notes were the dominant sounds..."
- Now, Arizona Game and Fish maintains tamarisk reserves on the Gila River for this species



The Developing Bosque

- 1700-1850: cienega rimmed with mesquite, large trees in this outer halo
- 1860s: a herd of 500 cattle in the cienega, no changes
- 1880s-1890s: arroyo downcut, lowering water table to bottom of the channel. Mesquite encroaches on former marsh
- 1880s-1920s: intensive woodcutting in bosque supplies Tucson fuelwood, secondary growth of mesquites occurs
- 1900-1940: Great Mesquite Forest may have been at its zenith

It's the Water Stupid

Before the US Senate in 1931, C. K. Smith, mayor of Tucson, testified:

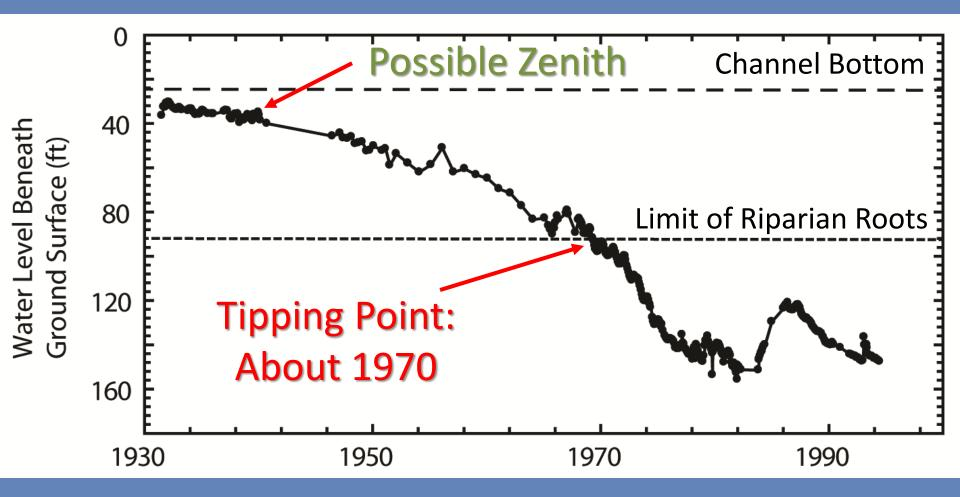
"The city of Tucson has been scouting for some time to get a larger and more available water supply for the city. Our engineer employed for the purpose of finding what the available sources of water were came to the conclusion that the Santa Cruz Valley carries from its watershed the largest and most valuable source of water for Tucson. We are a growing community. We have an adequate supply for the present but we must look forward to the future. Eight or nine miles up the river is the Indian Reservation. . . . It is the most available place for water in the entire river course. Now, I want to offer a tentative plan that might be of benefit to the Indian Service and also to Tucson. Our engineers have investigated the claim that there is more water than the Indians can ever use and more than Tucson can use for 50 years to come."

From Requiem for the Santa Cruz

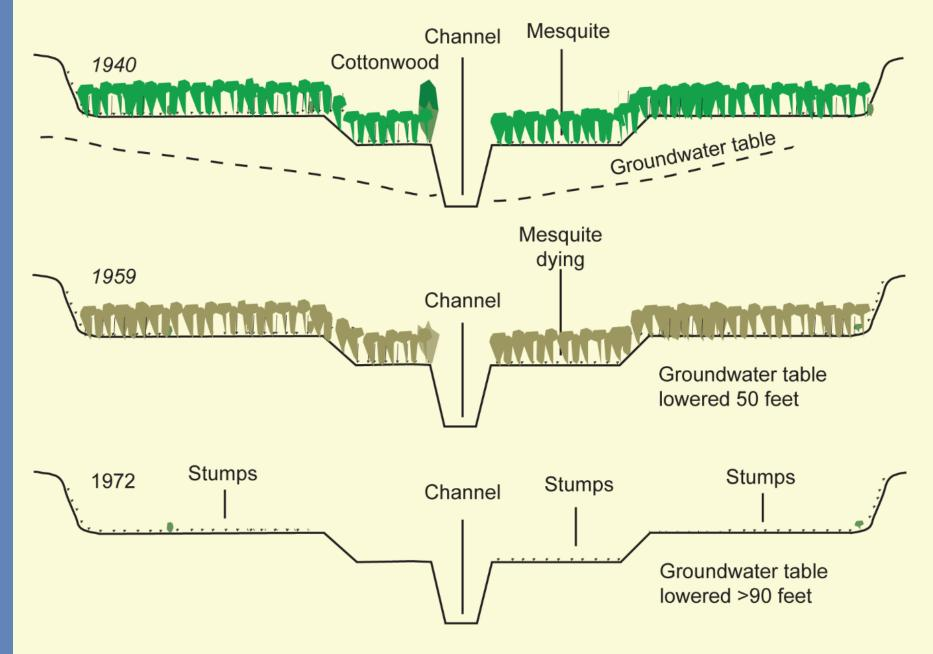
"The bosque withstood arroyo downcutting, clearing, and woodcutting, but this unique ecosystem could not withstand those stresses combined with the lowering of the underlying water tables." (p. 172)



It's the Groundwater, Stupid



Lower Groundwater, Kill Trees



Who Dunnit: Who Killed the Great Mesquite Forest?

- Was it Mahlon E. Layne, who invented the vertical turbine pump in the 1902, allowing aquifers to be pumped from below instead of from the surface?
- Was it Tucson Mayor C.K. Smith, who proposed to pump water out if the San Vier District in 1931?
- Or was iteeur priceless ecosy iteeur priceles ecosy iteeur priceles ecosy iteeur priceles ecosy iteeur priceles


Santa Cruz River at Martinez Hill





Santa Cruz River at Martinez Hill (1942)





Requiem for the Great Mesquite Forest

- ±85 species of summer birds, ±73 species nesting (early 20th century). No estimates of density.
- Now ±75 species, ±66 nesting at Sweetwater Wetlands, density has to be far lower.
- In 1940, 31 species of amphibians and reptiles. Now, 21 have been recorded, including different species.
- In 1940, 39 species of mammals, present number is unknown.

Other Equivalent Bosques?

- Bosque del Apache (Rio Grande, NM) cottonwood-willow
- Komatke Thicket (Santa Cruz River at Gila confluence) mesquite, unknown size
- Gila River at San Carlos River confluence (now under San Carlos Reservoir)
- Gila River at Colorado River confluence (now a tamarisk thicket)
- Colorado River delta

	1904	2004	
Class	Area (ha)	Area (ha)	
Cottonwood and willow	1404	1122	
Heavy mesquite timber	10,554	0	
Medium mesquite timber	896	157	
Scattering mesquite timber	9875	0	
All Mesquite	21,325	157	
Saltcedar	0	4928	
ALL TREES	22,729	6364	
Saltbush		185	
Seepwilllow		682	
Arrowweed		1591	
Emergent vegetation		639	
SHRUBS AND HERBS	57,536	3097	
TOTAL	80,265	9461	

Riparian Vegetation in the Colorado River Delta (Mexico)

Geeratat Messepopiotete Föresstst D,0571 ha

Controlling the Raging River In the 1880s, the problem was damaged properties and flooded houses. - Between 1890 and 1915, the problem was destroyed bridges and damaged properties. • In 1977 and 1983, the problem was destroyed bridges and damaged properties. Flood control on the Santa Cruz River, not riparian ecosystems, has been a priority for 130 years. August 1890

East approach to Congress Street Bridge



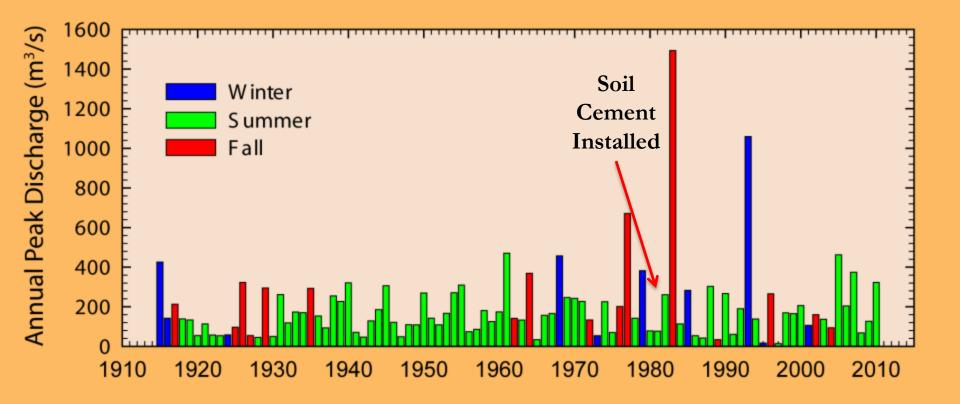
February 1915

EDER IS

20th Century Floods and Channel Change

- Channel widening occurred in the first third of the 20th century.
- Channel did not change much in the mid-20th century, mostly narrowed through reduced flow and trash dumping.
- Renewed widening/downcutting beginning in 1977 with Hurricane Heather, leading to installation of bank protection (soil cement).
- Large floods in 1983 and 1993 continued the widening in reaches without soil cement.

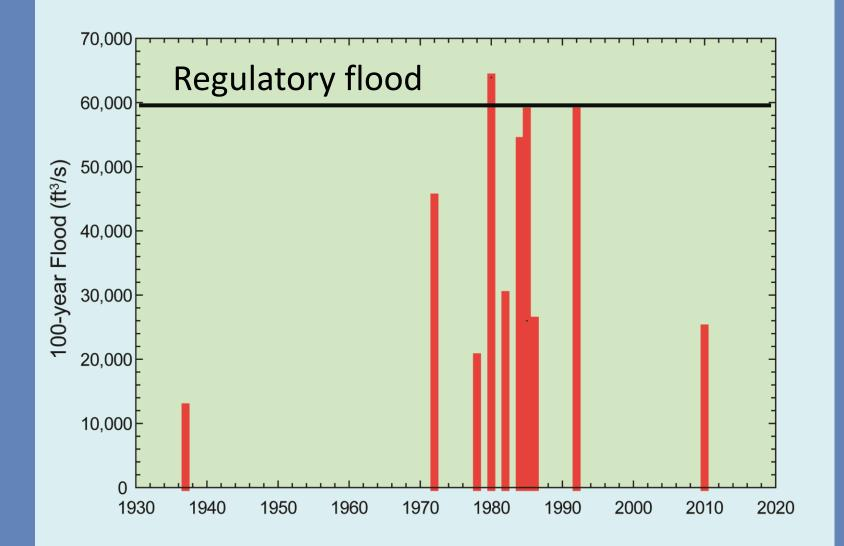
Santa Cruz River Flood Frequency



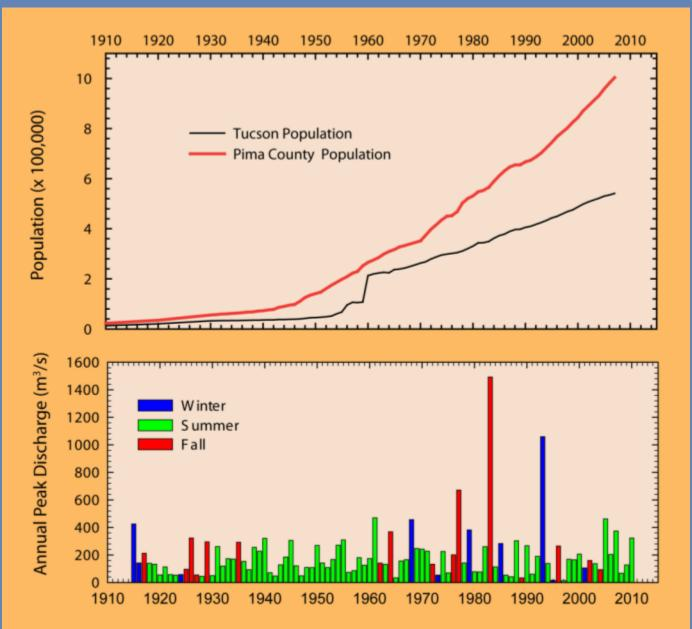
Santa Cruz River at Congress Street

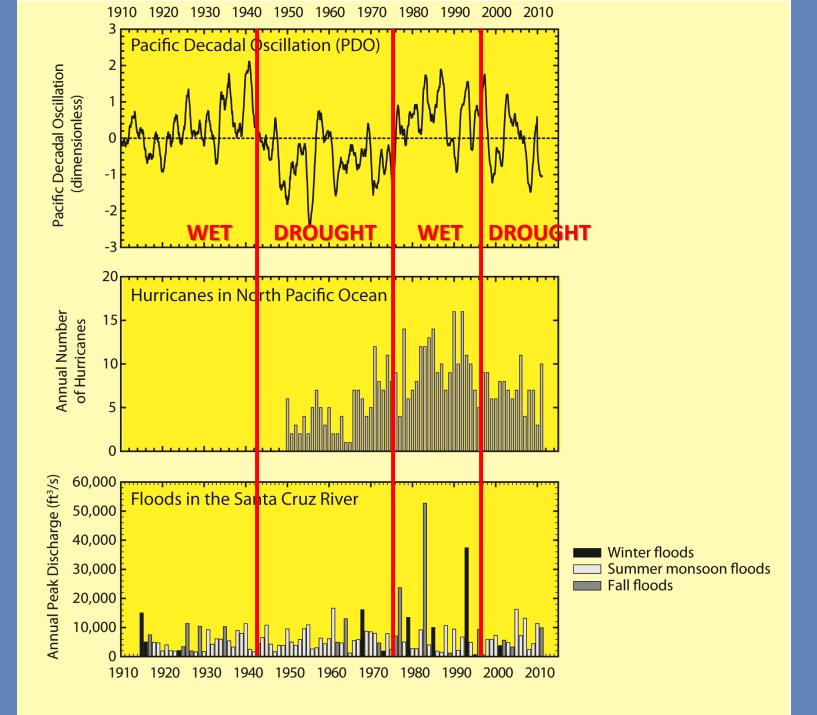


100-year Flood Estimates



Are Floods Related to Land Use?

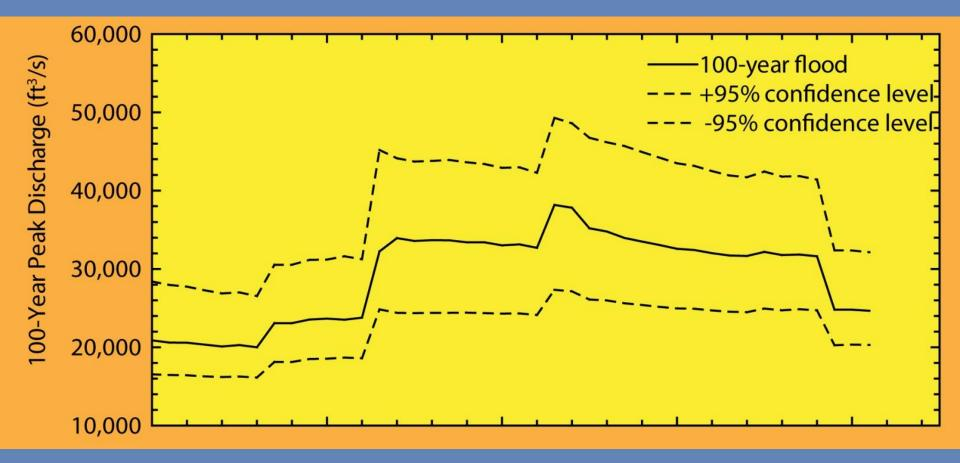




The Concept of Nonstationarity

- In time-series analysis, statistics in the time domain (e.g., flood-frequency analysis) require the assumption of stationarity
- Type 1 stationarity: time invariant mean and variance
- When the mean and variance change with time, the assumptions of flood-frequency analysis are violated – and the results wildly vary based on data used

Floods and Flood Frequency



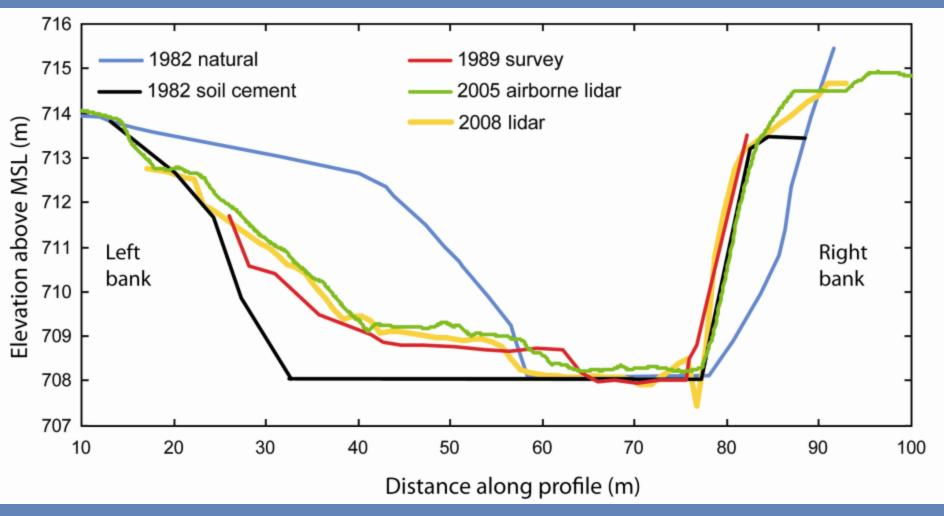
Is the Arroyo Filling?



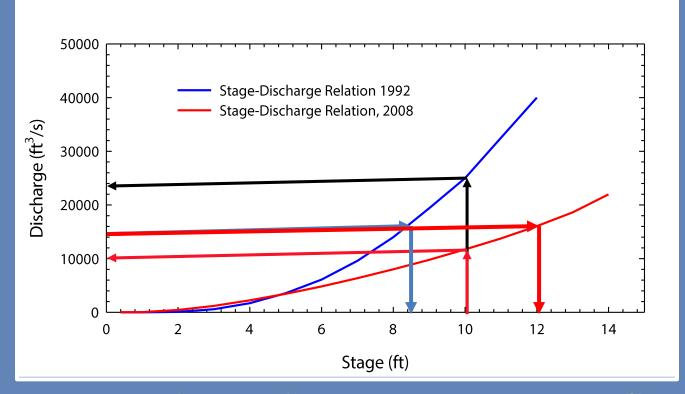
Change in Channel Cross Section

- The first data, other than the single cross section at the gaging station, was in 1982 (before soil cement)
- The 1982 soil cement installation was designed
- We established 12 cross sections and surveyed in 1989
- We used the 2005 aerial Lidar to obtain cross sections at the 1989 sites
- We used Terrestrial Lidar in 2008

Change in Cross Section 4

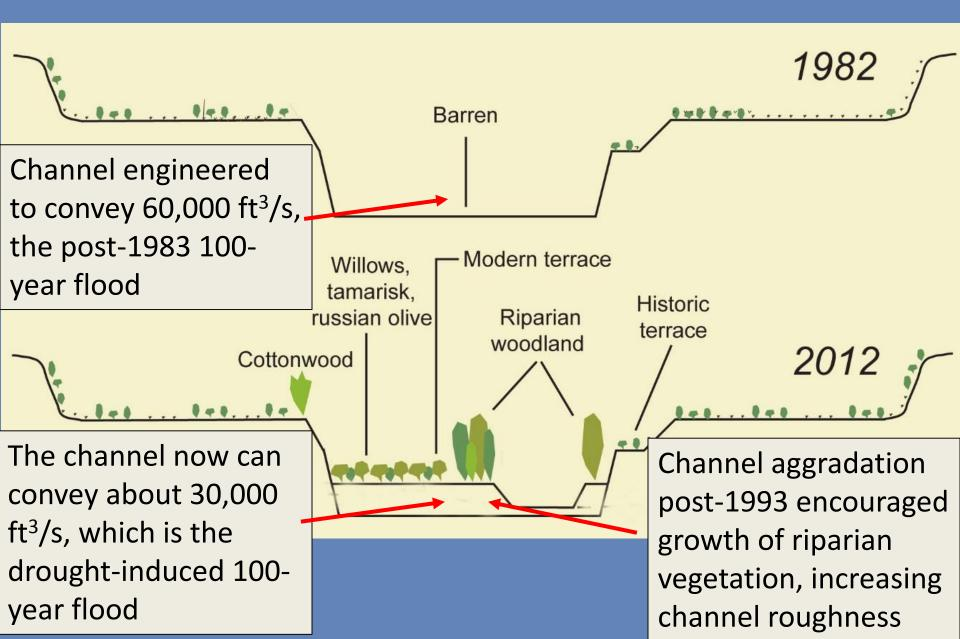



Evidence of Increased Flood Hazard in the Stage-Rating Curve



- 1992: channel contains 100-year flood
- 2008: channel contains 50-year flood

Oh The Irony of It All





WHAT DO WE WANT FROM OUR ARID-REGION RIVERS?

- Water for development
- Flood control for
 - infrastructure
- Ecosystems for biodiversity

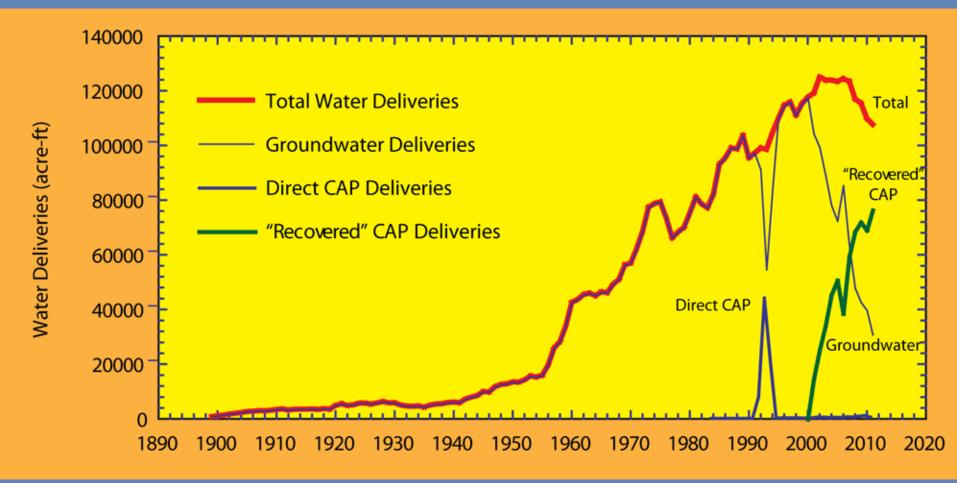
A Little Rant on Restoration

- "Restoration" is a euphemism for creation of designer ecosystems with little or no relation to what resources once were present
- "Restoration" typically has vaguely defined goals with little scientific basis
- If you hear the word "restoration" applied, immediately ask: "Restore to what and when?"

The Cottonwood Conundrum

- The common perception is that the big loss in riparian vegetation was cottonwood-willow forests.
- Moreover, avian studies emphasize cottonwood-willow resources as most important, de-emphasizing mesquite bosques.
- Until very recently, "restoration" focused on planting cottonwood and willow, not mesquite.

It's the Groundwater, Stupid



Data Section, Tucson Water (2012)

It's the Reclaimed Water Stupid

Narrow, linear riparian ecosystem

Santa Cruz River downstream from Ina Road

Santa Cruz River Upstream from Valencia Road



Santa Cruz River Downstream From Irvington Road

Trapezoidal cross section, conveys design flood

Santa Cruz River Upstream From Irvington Road

High banks, wide cross section prevent overbank inundation

limits channel widening

> Have your cake and eat it too: grow as much riparian vegetation as you want and still have flood control. But you have to water it.