


# ARIZONA WATER FACTSHEET

Mark Apel, MaryAnn Capehart, Taylor Simmons WRRC Seminar Series March 16, 2023





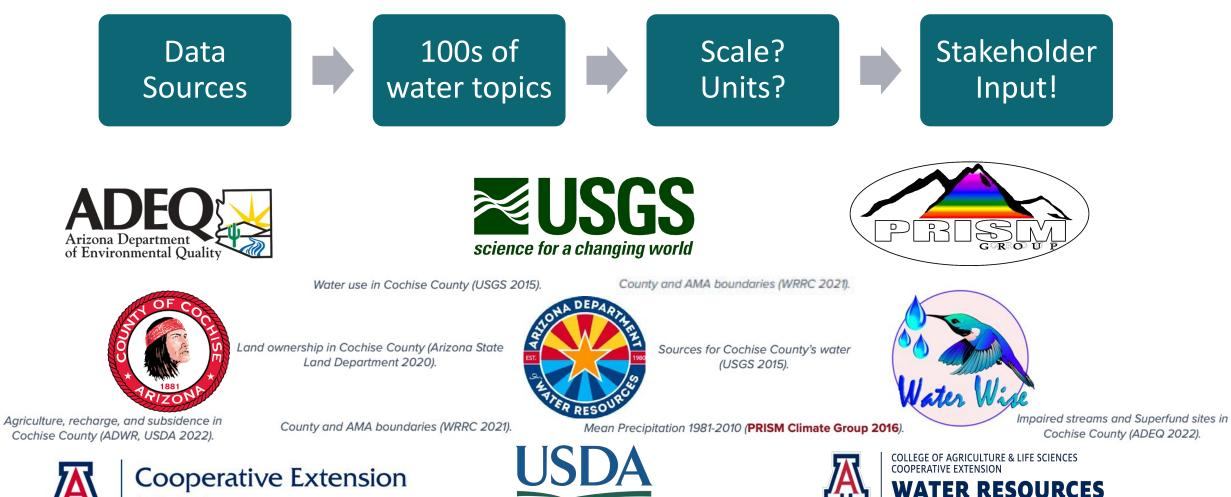
# **Development of the Arizona County Factsheets**



Old Main, University of Arizona, 1902 Courtesy of UArizona Special Collections. The WRRC is a unit of the University of Arizona Cooperative Extension System

Bridging the research and educational outreach of the university with the needs of our communities.

# **Untangling Water Information, County by County**



Cochise County

3

**RESEARCH CENTER** 

# **Covering Water Topics from A to Z**

### **Statewide Context**

Water Sources

Water Use

Water Quantity

Water Quality

Sustainable Management

**Future of Cochise Water** 




**Cochise County** Get to know water in your county



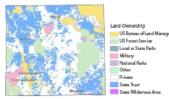
Water in Arizona

Arizona's future depends on sustainable water supplies, which in turn depend on vigilant and innovative management of those supplies. In our varied landscapes, from low deserts to high mountains, counties and communities face different water challenges and take different approaches to addressing those challenges. while conforming with regional, state, and federal requirements. The Arizona Department of Environmental Quality (ADEQ) is responsible for water quality and tasked with enforcing federal environmental standards. The Arizona Department of Water Resources (ADWR) oversees the use of surface water and groundwater, which are legally distinct though physically interconnected. ADWR regulates groundwater more strictly in Active Management Areas (AMAs) than in the rest of the state.

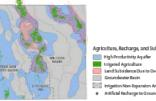


Water in Cochise County

From mountain woodlands to desert scrub, Cochise County is home to diverse life zones and biomes. Precipitation varies widely from 11 to 41 inches annually in the county, which supports large areas of farming as well as riparian habitat located near naturally flowing streams and springs. Some perennial streams such as the San Pedro River, which runs north from Mexico, provide refuge for hundreds of species of birds, plants, and animals. Approximately 40% of the county is privately owned, more than twice the average for Arizona of just 18%. State and federal ownership account for most of the remaining land.

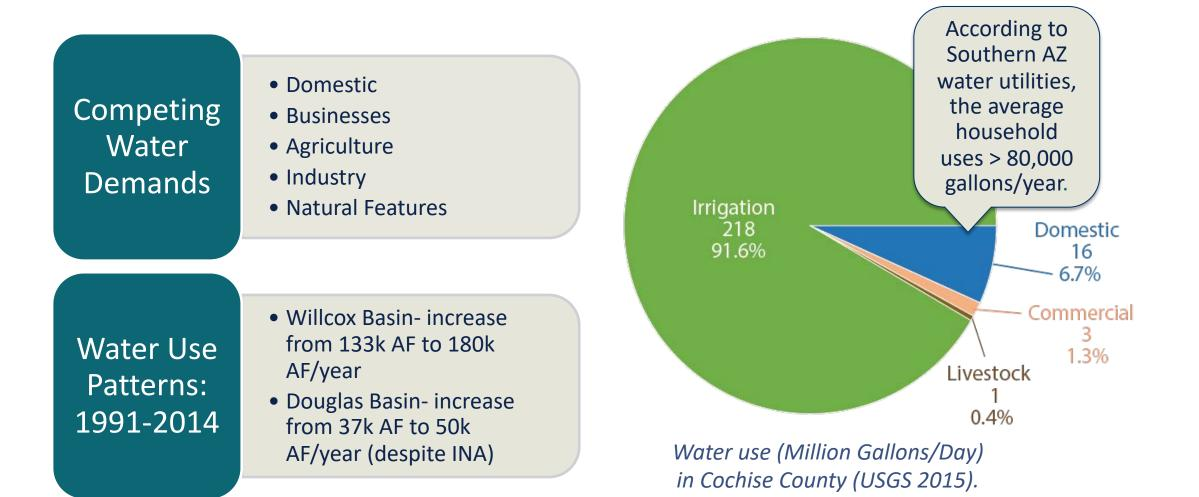


Land ownership in Cochise County (Arizona State Land Department 2020

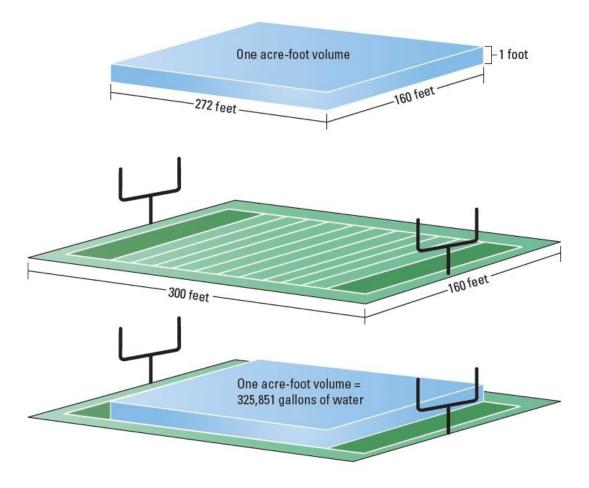


Agriculture, Recharge, and Subsidience Land Subsidence Due to Overpumping Intestion Non-Equansion Area (INA

### **Water Use and Patterns**

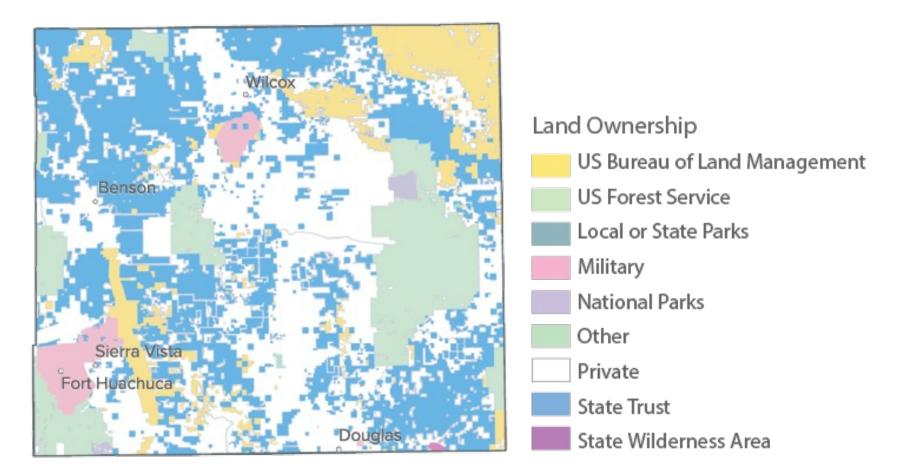


#### **Acre-Foot Context**



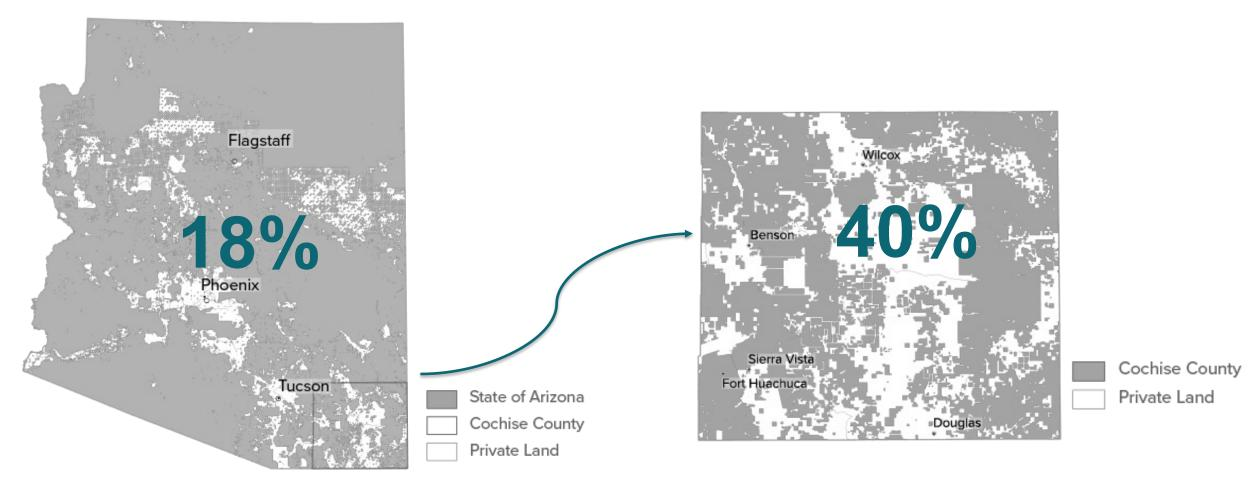
One acre foot is equal to about one football field covered in a foot of water (USGS 2020).

### **Land Ownership and Management**



Land ownership in Cochise County (Arizona State Land Department 2020).

#### Land Ownership Influences Water Use



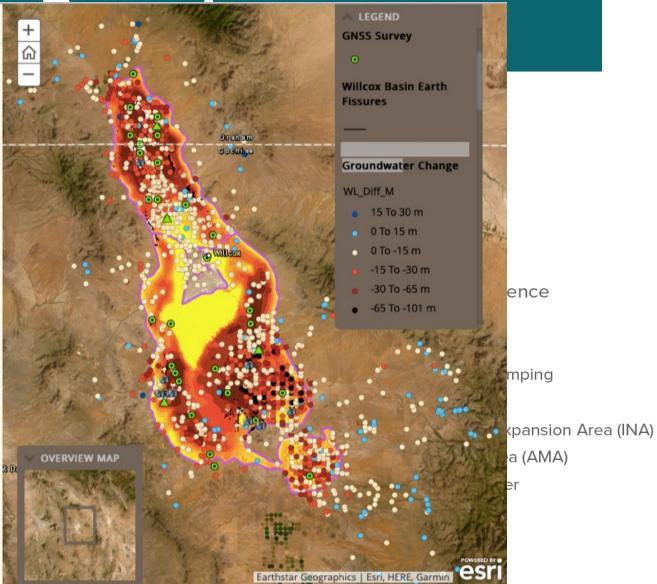
Private land in Arizona (Arizona State Land Department 2020). Private land in Cochise County (Arizona State Land Department 2020).

#### AZ Dept of Water Resources

#### Land Subsidence in the Willcox Basin

The Willcox Groundwater Basin has the highest land subsidence rate in Arizona. Due to groundwater pumping far exceeding the natural mountain front recharge, groundwater levels will likely continue to decline, resulting in continued land subsidence. There are no external sources of surface water currently available or planned for the Willcox basin that could supplement groundwater use and slow the declining groundwater levels. It is estimated that current groundwater production exceeds recharge by a factor of three to eight in the Willcox Basin.

More information on land subsidence please visit: <u>ADWR</u> <u>Hydrology</u>



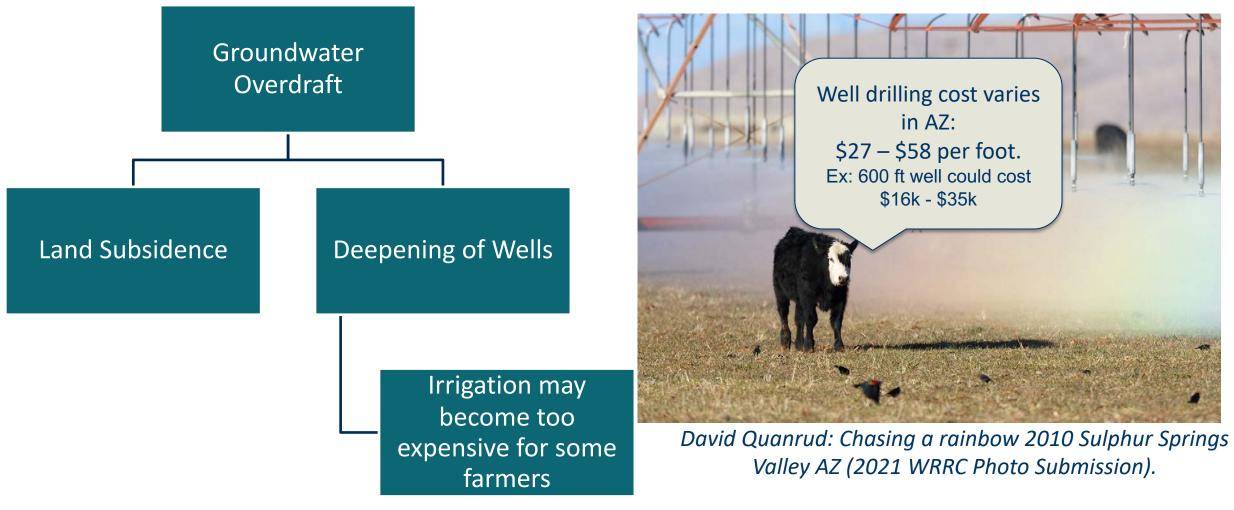
<sup>(</sup>ADVVK, USDA ZUZZ).

Sources f

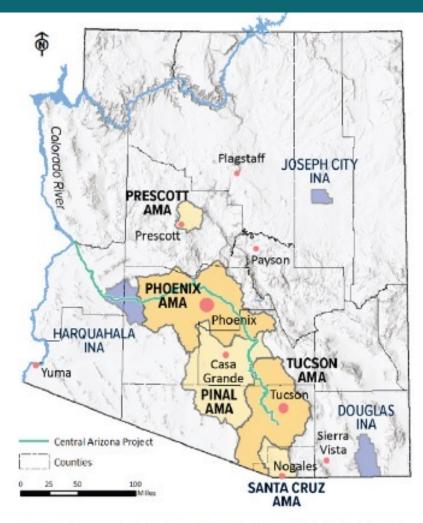


What is land subsider

### **Groundwater Quantity Challenges**



### Douglas Basin: Groundwater Regulation Before Dec. 2022



County and AMA boundaries (WRRC 2021).

#### **Douglas INA**

- Limited irrigatable land
- Nonexempt annual well reporting
- "Intent to Drill" notice

#### Reasonable Use Doctrine

- Beneficial use
- Ex: drinking water, gardening, watering livestock

#### Mandatory Adequacy Jurisdiction

- In 2007, Cochise County elected
- Requires developers to prove water adequacy as determined by the ADWR

# **Strained Water Budget Despite Regulation**



#### **Overview of Factors**

- •Megadrought
- •Expansion of corporations
- •Competing water demands
- •Groundwater overdraft
- •Recorded anecdotes of drying wells
- Land subsidence
- •Loss of ecosystems
- •Strained economies

#### Groundwater Management Act- Statute § 45-415

 Allows designation of an active management area on petition by ten percent of the registered voters residing within boundaries of the proposed AMA. The Board of Supervisors or Cochise County called for an election to designate Willcox and Douglas Basins into AMAs.

# **First Citizen-Initiated AMA**

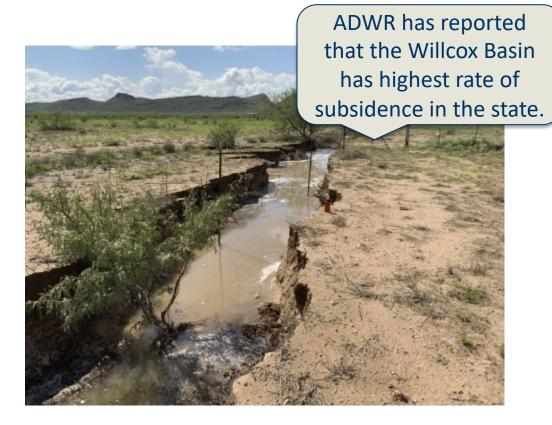


Image: Joseph Cook

# **Opposition and Defense**

- Rural Water Assurance
- Arizona Water Defenders

Turn Out

- 6,400 registered voters in Willcox
- 13,460 registered voters in Douglas

### Outcome

• Douglas INA  $\rightarrow$  Douglas AMA

### Douglas INA vs AMA

INA

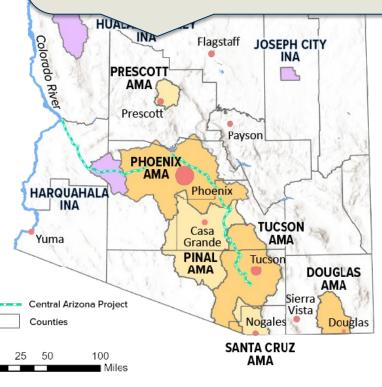
AMA

- Prohibits groundwater expansion for new irrigation operations prior to 1980
- "Unlimited" withdraw if land is grandfathered

- ADWR closely monitors large-scale users
- Best Management Practices
- Conservation plans for agriculture, municipalities, and industries
- Assured Water Supply for developers
- AMA Management Goals
- Well spacing requirements



 INA and AMA Similarities:
Reporting for nonexempt wells
Overall goals: Ensure thriving economies and a sustainable water supply



County and AMA boundaries (WRRC 2023).

#### 14

# **Future of Douglas AMA**



Eric Jewett- Cattle Cup (2022 WRRC Photo Submission).

#### What we know

- AMA designation replaces INA.
- Irrigation can continue if lands were legally irrigated five years preceding election.
- Groundwater withdraw permits:
  - Individuals and entities with irrigation authority need to apply for a grandfathered right 15 months after the election.
  - Cities, towns, private water companies, and irrigation districts are required to obtain service area right to withdraw for delivery.

# **Future of Douglas AMA**



*Eric Jewett- Cattle Cup* (2022 WRRC Photo Submission).

#### What we know

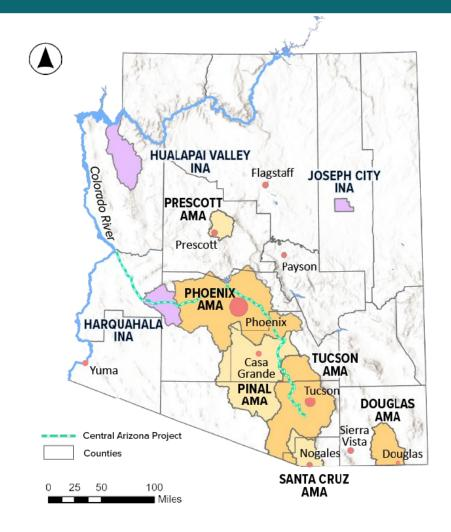
- Nonexempt wells must measure groundwater withdraws with measuring device and method approved by ADWR.
- Under current statutes, there is no groundwater withdraw fee.
- There may be a water quality assurance fee for nonirrigation uses.
- Grandfathered rights application fees have been announced.
- ADWR director will appoint area director for the AMA, and the governor will appoint members for the groundwater users advisory council (GUAC) to inform management goals.
- Director of ADWR will propose AMA management goal no later than two years after designation.
- Public hearing on the proposed goal and management plan.
- The last AMA was the Santa Cruz (1994).

# **Douglas AMA Timeline**

#### Douglas AMA designation December 1st, 2022



# **Stakeholder Involvement**



#### Get Involved!

- Five GUAC members are appointed for six-year terms to represent groundwater users in their respective AMA. They provide advice and recommendations to the AMA Director on groundwater management programs and policies within the AMA.
- The management plan goes up for public comment.
- Stakeholders can attend public hearings and initiate judicial review if needed.
- If groundwater withdraw fees do get approved, the fees are limited to a maximum of two dollars per acre-foot per year, and funding helps water users achieve efficient use, helping the AMA meet its water management goal.
- There is another source!!!

#### County and AMA boundaries (WRRC 2023).

# **Questions?**



James Bowman- Whitewater Draw (2021 WRRC Photo Submission).

#### **Mark Apel**

Environmental Projects Coordinator Cochise County Engineering and Natural Resources

Mapel@cochise.az.gov

#### Mary Ann Capehart

Coordinator, Retired UA Waterwise Program macapehart@icloud.com

#### **Taylor Simmons**

Outreach Assistant WRRC <u>Tbwilliams@arizona.edu</u>



